Earlsburn

Earlsburn Extension

Wireline: Proposed Development


 OS reference:
 268140 E 685856 N

 Eye level:
 251.8 mAOD

 Direction of view:
 86°

 Nearest turbine:
 0.46 km

Horizontal field of view:90° (cylindrical projection)Principal distance:522 mm 522 mm 841 x 297 mm (half A1) Paper size: Correct printed image size: 820 x 260 mm



Scoping Viewpoint 10: Sir John de Graham's Castle © Crown copyright, All rights reserved (2024). Licence number 0100031673

Wireline: Proposed Development


 OS reference:
 278971 E 694035 N

 Eye level:
 99.5 mAOD

 Direction of view:
 228°

 Nearest turbine:
 12.11 km

Horizontal field of view:90° (cylindrical projection)Principal distance:522 mmPaper size:841 x 297 mm (half A1)Correct printed image size:820 x 260 mm



Scoping Viewpoint 13: Stirling Castle © Crown copyright, All rights reserved (2024). Licence number 0100031673

Durieshill	Greengairs
Easter Glentore	Torbrex Farm
Greendykeside	
Greengairs East Resub	_
- · · ·	

Wireline: Proposed Development

 OS reference:
 280908 E 695659 N

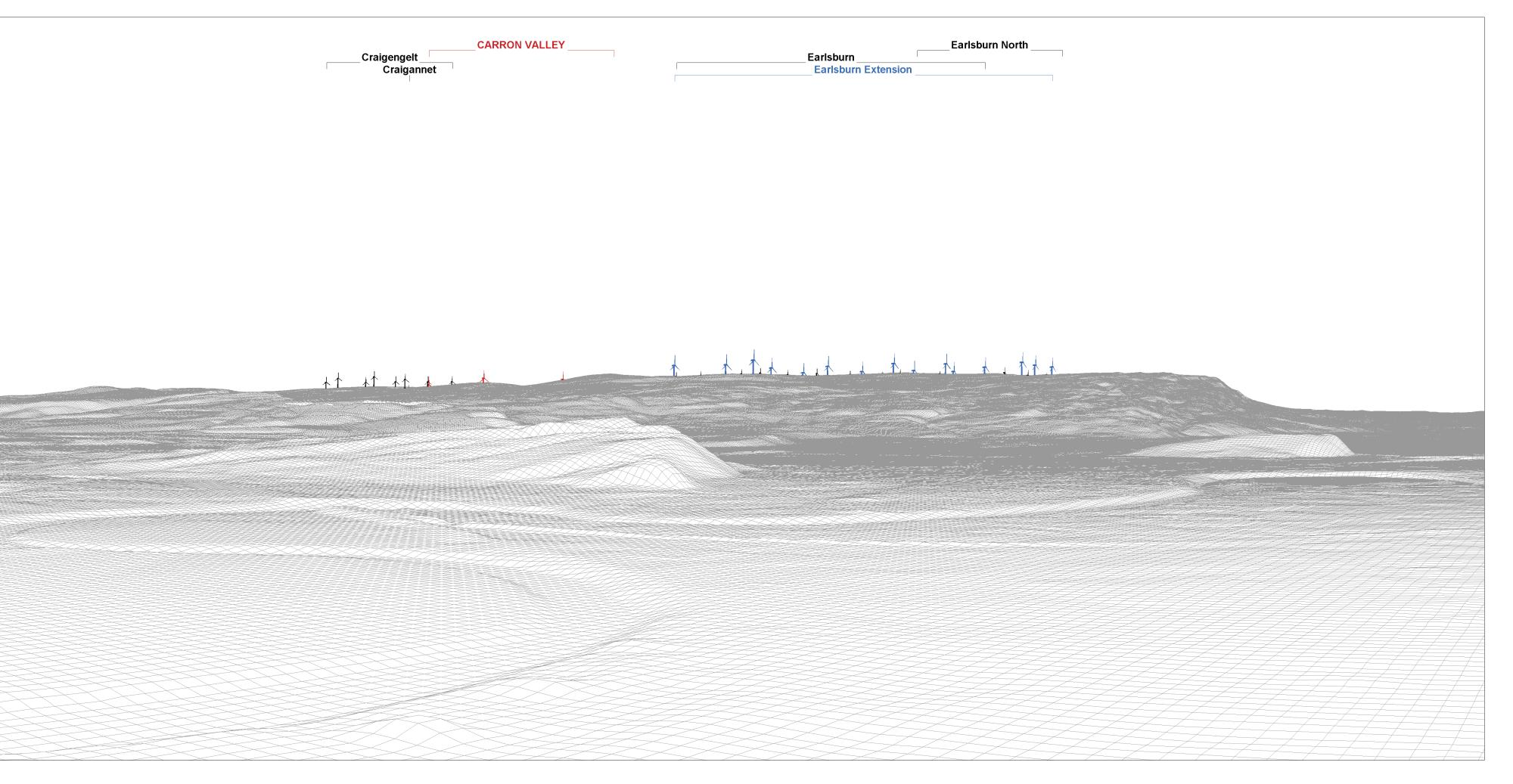
 Eye level:
 108.8 mAOD

 Direction of view:
 220°

 Nearest turbine:
 14.62 km

Horizontal field of view: Principal distance: Paper size: Correct printed image size: 820 x 260 mm

90° (cylindrical projection) 522 mm 841 x 297 mm (half A1)



Scoping Viewpoint 14: Wallace Monument **Carron Valley Wind Farm**

© Crown copyright, All rights reserved (2024). Licence number 0100031673